UIRWMA | Agenda

Meeting date time 2/15/2018 Business Meeting 5:00-5:15 PM Presentations 5:15 | Meeting location Decorah City Council Chambers

BUSINESS MEETING

1	Agenda topia	Call Meeting	to Order	Presenter	John Reard
	Adelida lobid	- Cull Meelling	io Oluei	E3E E	Julii beala

2) Agenda topic Approval of Minutes 11/9/17 meeting | Presenter John Beard

Discussion:

Action items Motion Second

Approve Minutes from 11/9/2017 meeting Andy Carlson

Jan McGovern

3) Agenda topic Set Next Meeting Time/Date and Adjourn Business Meeting | Presenter John Beard

Discussion:

Action items Motion Second

Next Meeting: June 7th at 5:00 PM at Decorah City Council Mark Jensen Andy Carlson

Presentations:

Update from Iowa Flood Center:

Antonio Arenas – Using FEMA data to assess flooding in Iowa

Update from Northeast Iowa RC&D:

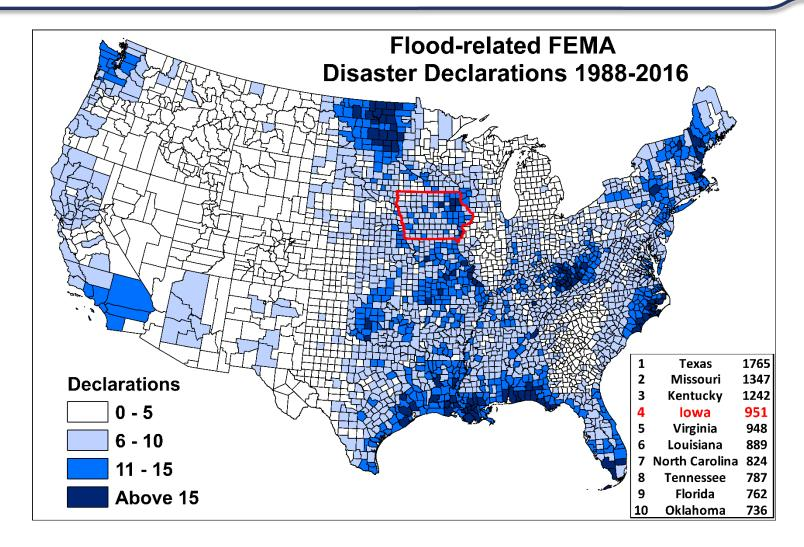
Upper Iowa River Watershed Plan Development Update

Upper Iowa River WMA Coordinator Update:

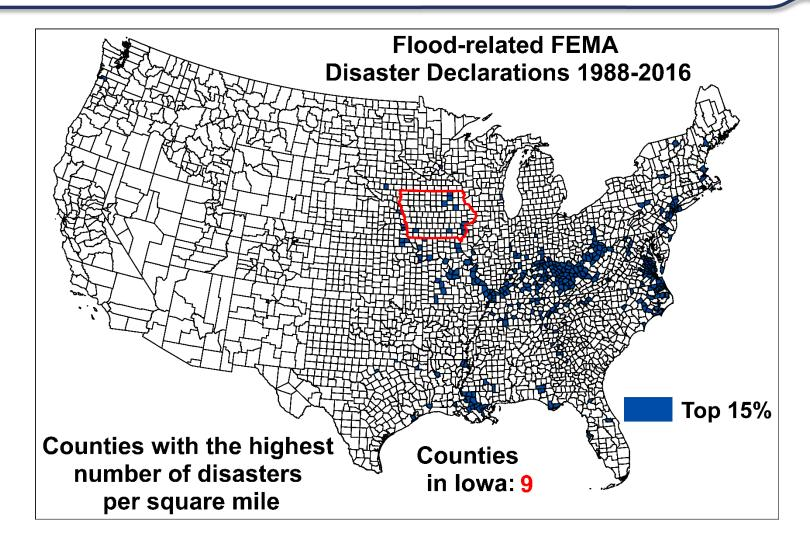
• Matt Frana - UIR Project Coordinator Update



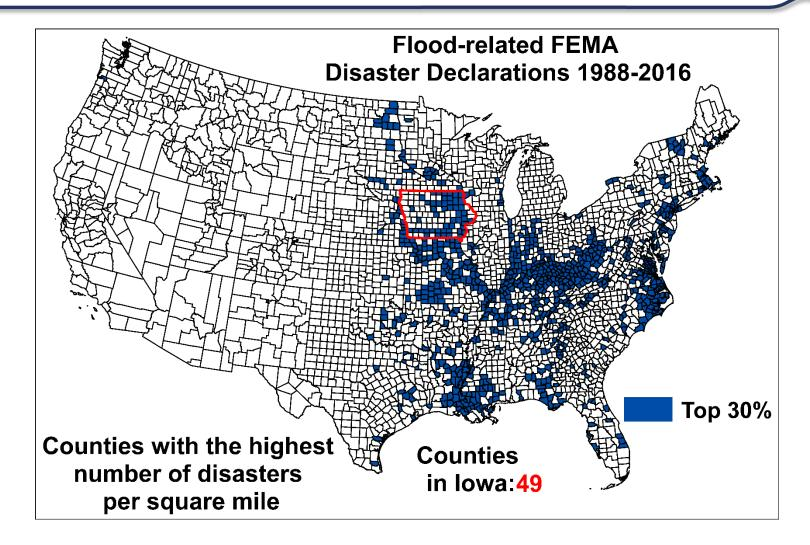




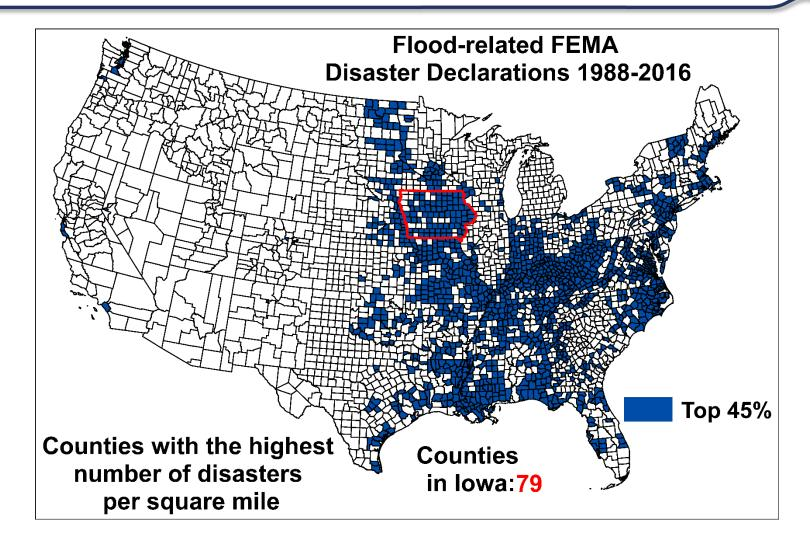




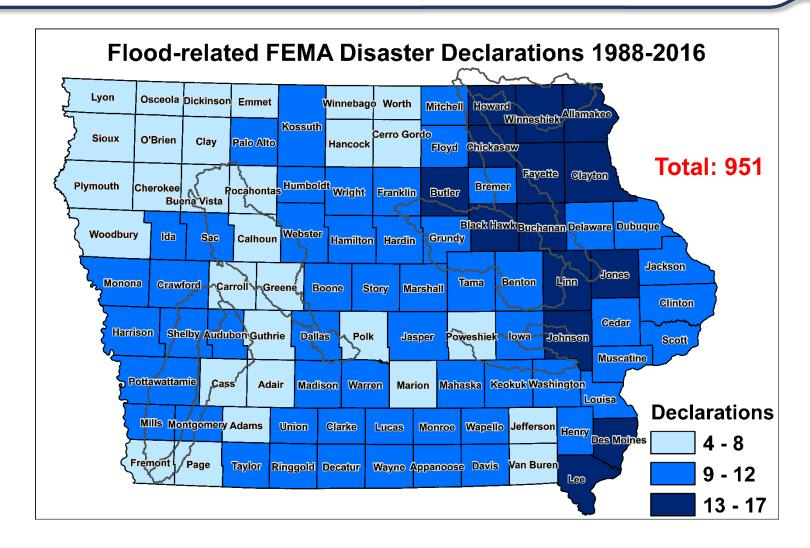




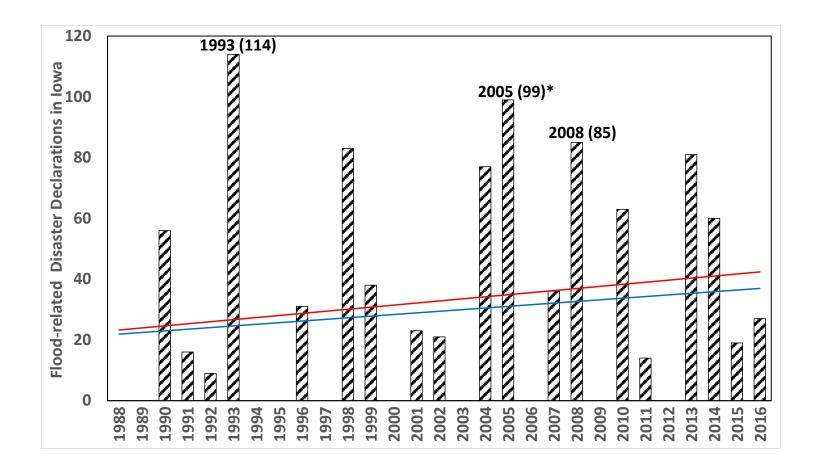




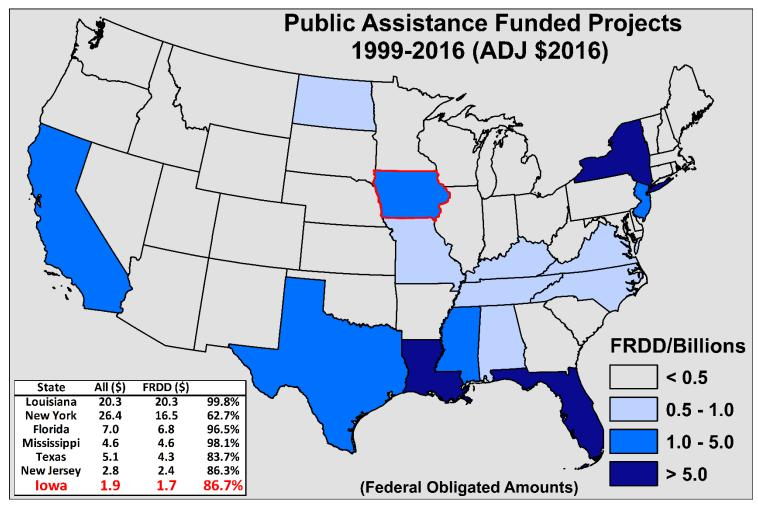








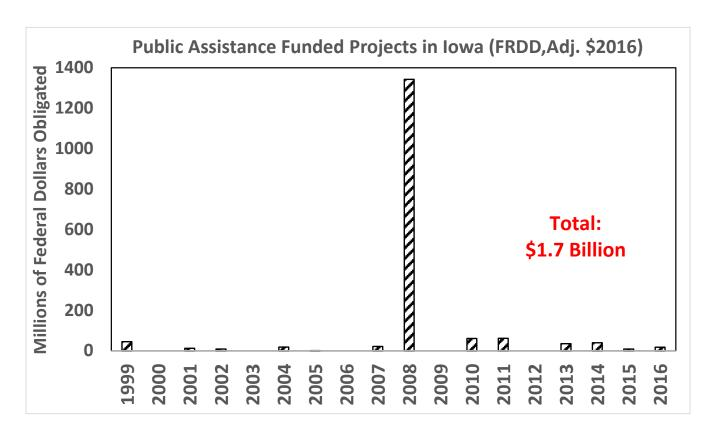








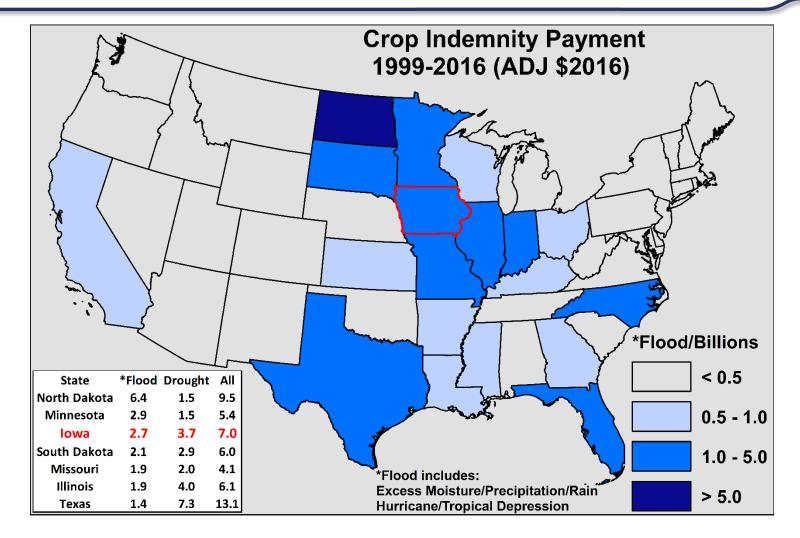
FEMA provides supplemental Federal disaster grant assistance for debris removal, emergency protective measures, and the repair, replacement, or restoration of disaster-damaged, publicly owned facilities and the facilities of certain Private Non-Profit (PNP) organizations through the Public Assistance (PA) Program (CDFA Number 97.036).



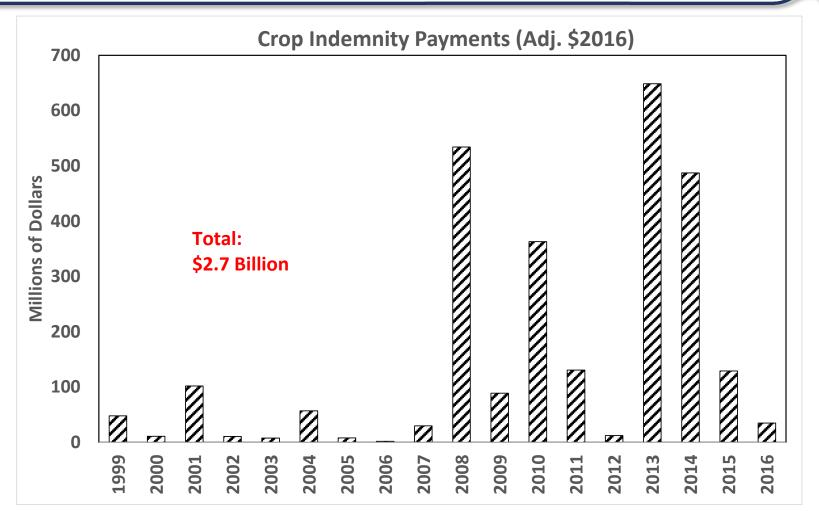
* Flood-related disasters

FEMA provides supplemental Federal disaster grant assistance for debris removal, emergency protective measures, and the repair, replacement, or restoration of disaster-damaged, publicly owned facilities and the facilities of certain Private Non-Profit (PNP) organizations through the Public Assistance (PA) Program (CDFA Number 97.036).

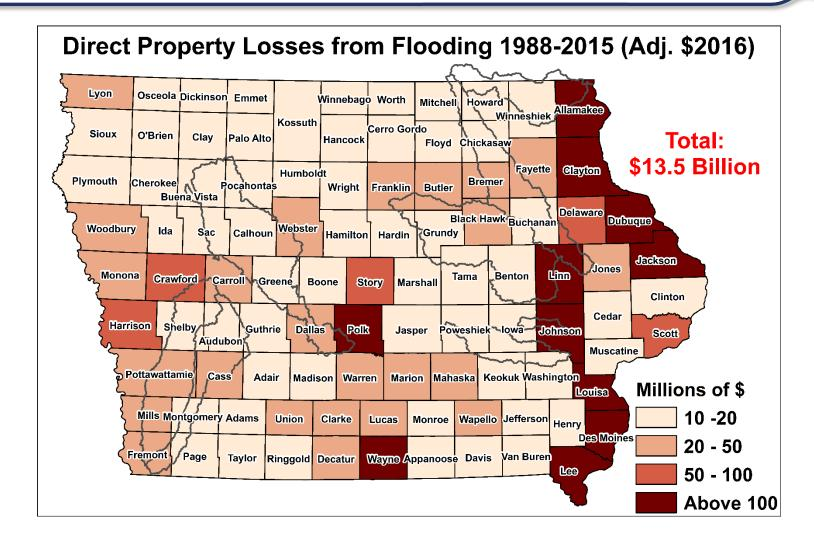




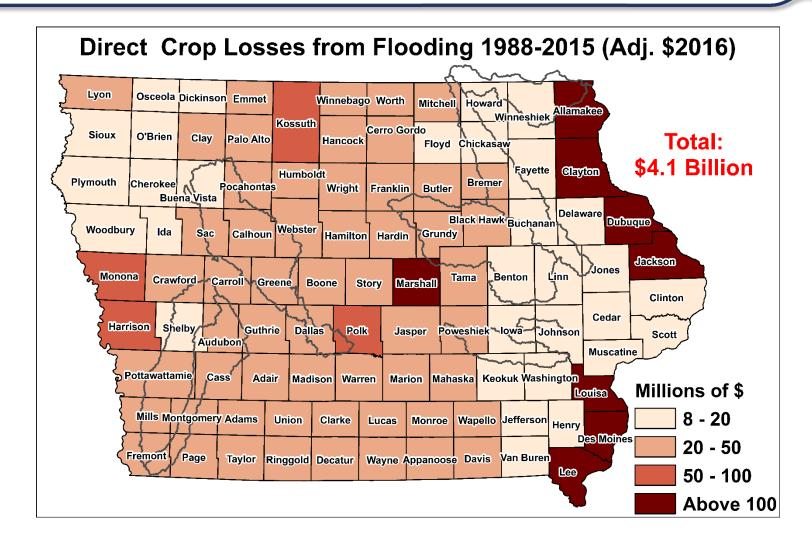




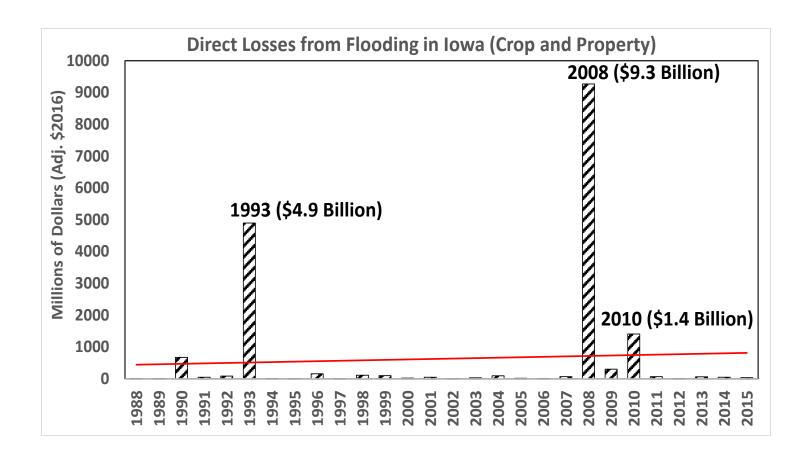
Iowa. USDA Payments. Damage Description: Excess Moisture/Precipitation/Rain
Hurricane/Tropical Depression



















Planning Update February 15, 2018

Ross Evelsizer, Watershed Planner ross@northeastiowarcd.org

Megan Buckingham, Watershed Outreach Coordinator megan@northeastiowarcd.org

Tori Hartman, GIS Analyst & Project Technician tori@northeastiowarcd.org

Northeast Iowa RC&D: 563-864-7112



Public Open House Meetings

THE UPPER IOWA RIVER WATERSHED

Open House!

CHECK OUT THE POSTERS TO LEARN MORE ABOUT...



IOWA AS A MODEL FOR THE NATION



The Watershed Itself

SHARE WHAT YOU VALUE AND ARE CONCERNED ABOUT.

TELL US WHAT URBAN AND RURAL FLOOD REDUCTION PRACTICES YOU WANT TO SEE IN THE UPPER IOWA RIVER WATERSHED.



QUESTIONS? TALK TO NORTHEAST IOWA RC&D STAFF -- THEY'RE ALL WEARING NAMETAGS



Dorchester – November 14th Decorah – November 27th Cresco – November 28th



Public Open House Meetings



Gather input ::

What do people value in their watershed?

What are people concerned about?

What do watershed residents and landowners want to DO on their land & in their communities to increase resilience?



Public Open House Meetings: Dorchester





Public Open House Meetings: Dorchester





Public Open House Meetings: Decorah





Public Open House Meetings: Decorah





Public Open House Meetings: Decorah





Public Open House Meetings: Cresco





Public Open House Meetings: Cresco





Public Open House Meetings: Cresco





Canoe Creek Landowner Meeting with Seed Savers Exchange





Education & Outreach Plan

Organize outreach around proposed target audiences:

- Rural landowners and producers
- Urban community members and business owners
- Decision-makers and officials
- Youth and Students



Education & Outreach Plan

Coming Soon: RC&D Stormwater Demonstration & Education





Education & Outreach Plan




Landowner Neighborhood Meetings

- Farmer-to-farmer connections
- Creative new ideas
- ...and we know folks are interested!



And in other planning news...



- Emergency Response Meeting
 - hosted by Luther College
- Decorah Community Planning
- Flood Mitigation Planning
- Flood Forecasting & River Gauges

....and more!



Questions?



Ross Evelsizer, Watershed Planner ross@northeastiowarcd.org


Megan Buckingham, Watershed Outreach Coordinator megan@northeastiowarcd.org

Tori Hartman, GIS Analyst & Project Technician tori@northeastiowarcd.org



Project Coordinator Update

Matt Frana February 15th 2018



Project Progress

▶ Road Structures:

▶ 3 sites surveyed by Winneshiek County Engineers. (4 total)

Private sites:

- ▶ 4 more sites surveyed (5 total).
- ▶ 2 preliminary design/estimates completed.

Project Progress

- ► Have been in contact with several interested landowners:
 - Creating spreadsheet list and folders for potential participants locations
 - ▶ 10+ sites to check out once weather changes.
- ► Technician Update:
 - ► Interviews complete...offer made.
- Additional practices in the works:
 - Waterways and prairie strips
 - Waterways and improved farming direction





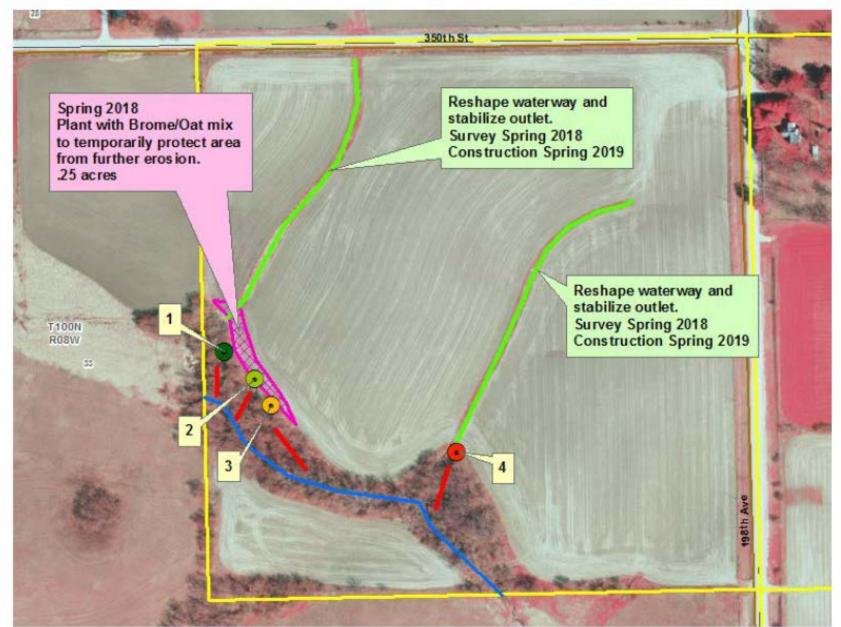


Figure 1: Priority Recommendations. Pink- Critical area to seed to grass; Numbers – erosion points; Green - waterways



Figure 5: Current Farming Direction

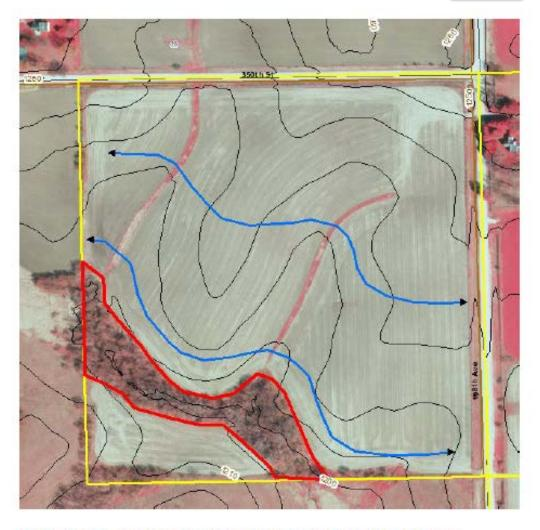
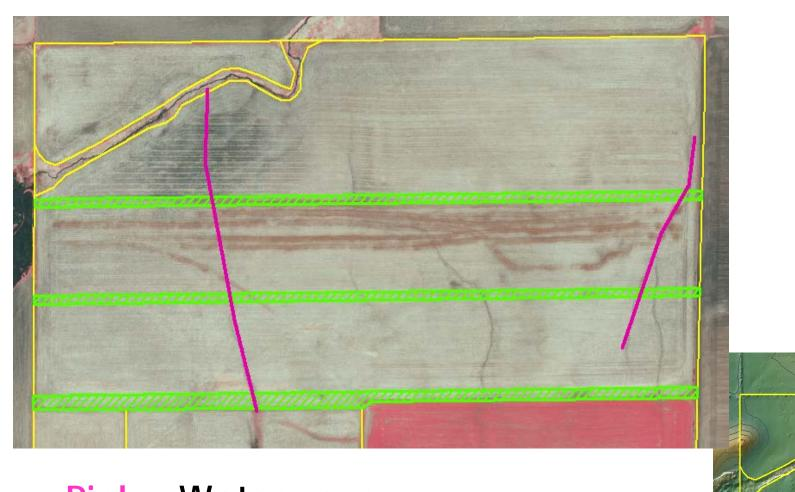


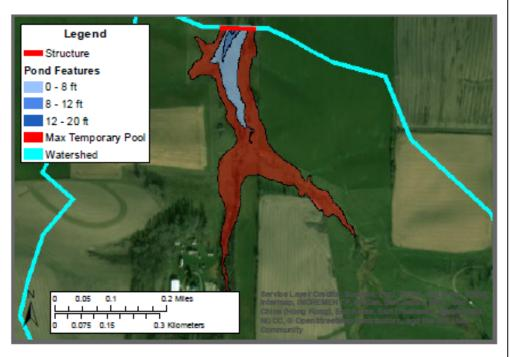
Figure 6: Blue = Recommended Farming Direction; Black = Contour lines;





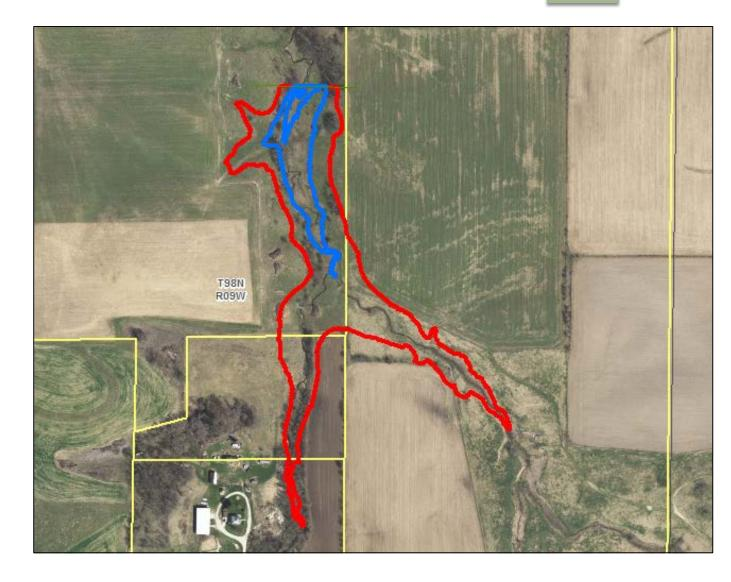
Pink - Waterways Green - Prairie STRIPS

PondBuilder POND PLAN Client: Location: Twp/Rng/Sec:



Information and Estimated Cost				
Permanent pool surface area	1.79 ac			
Maximum pool depth with no excavation	14.0 ft			
Cost (includes all fill, pipe and excavation costs)	\$54,993			

AGREN – Pond Builder



Public Outreach

COVER CROP FIELD DAY

Field Day Sponsors: Iowa Learning Farms, Upper Iowa Watershed Management

Authority, Winneshiek County Soil and Water Conservation District and Natural Resources Conservation Service

AGENDA

JAKE GROTH

Winneshiek Co. Farmer

RICK CRUSE

ISU Agronomy Professor

NEIL SASS

NRCS, Area Agronomist

MATT FRANA

Upper Iowa Watershed

TUESDAY, NOVEMBER 21, 2017 12:30M-2:30PM

Winneshiek Co. NRCS Office 2296 Oil Well Rd Decorah, IA

Field Day is free, open to the public, and includes a complimentary meal RSVP to 563-382-8777 ext 3 or Matt.Frana@ia.nacdnet.net

 Discussed soil conservation practices and the importance of soil health.

- Presenter Jake Groth
 - Started transitioning to no-till in 2010 and cover crops 2012
 - Trying a variety of cover crops and methods.
 - Great job of presenting what he has done, what works, what doesn't.

Public Outreach

- RC&D Upper Iowa River Watershed Open House Meetings:
 - ▶ Dorchester 11/14/17
 - Decorah 11/27/17
 - ► Cresco 11/28/17
 - ▶ Seed Savers 1/24/18
 - ▶ More info in newspaper about conservation practices
- Article in Winneshiek and Allamakee County SWCD newsletters

Additional

Future Plans:

- ▶ Iron out environmental review and cultural resources review process with current projects. Continue working towards completing projects.
- ▶ Present at Farm Bureau meeting 3/12/18
- ► Continue to develop newsletter/webpage/Facebook page.

▶ QUESTIONS?